



## Postgraduate Certificate Software Programs for Wildlife Monitoring

» Modality: online

» Duration: 12 weeks

» Certificate: TECH Global University

» Credits: 12 ECTS

» Schedule: at your own pace

» Exams: online

We bsite: www.techtitute.com/us/veterinary-medicine/postgraduate-certificate/software-programs-wild life-management with the composition of the

## Index

 $\begin{array}{c|c} 01 & 02 \\ \hline & Dijectives \\ \hline & & & \\ \hline & &$ 

06 Certificate

p. 32

## 01 Introduction

Geographic information systems (GIS) are one of the rising technologies capable of analyzing and representing territorial information related to species distribution and field surveys. Using GIS software, even when implemented with additional resources (such as programming or statistics), it is possible to represent field data, analyze it methodologically, execute distribution simulations, evaluate territory suitability or predict the movement of individuals.

Likewise, it is necessary to have mapping data to visualize information related to a species, its distributions or natural environments. Cites, traces, and boundaries of Protected Natural Areas or natural resources are some of the key elements to visualize and manage species distribution information, which will be analyzed throughout the program.





## tech 06 | Introduction

Unlike other training programs, the Postgraduate Certificate in Software Programs for Wildlife Monitoring approaches wildlife management from an interdisciplinary point of view.

Wildlife management covers a wide spectrum of lines of research and action, in addition to the study of health surveillance and disease control, which is usually the general line of study in similar programs. However, in the future, veterinary professionals will have to face other lines of work in biodiversity conservation, which are also extensively developed throughout the syllabus.

Nowadays, it is difficult to find a program like this one, which provides students with specialized information in the use of the most common software in daily practice. Today there are many computer tools available that are considered necessary and that facilitate and increase the level of quality of work, which are considered necessary.

Using GIS, it is possible to process and manage territorial data to represent results or interpret information on a large scale. In this way, it is, therefore, possible to plan in advance the lengths of a transect, plan territorial sampling points, analyze species richness and densities, combine environmental variables or model the most appropriate areas to geographically identify locations where a species can be found or reintroduced.

Species biology is not only based on theoretical knowledge, but also on spatial and geolocalized data. The only way to understand and visualize how species are distributed is by using Geographic Information Systems to represent and model the data.

This complete training program is designed by professors with the highest recognized degree of specialization, thus guaranteeing its quality in all aspects in wildlife, both clinical and scientific. A unique opportunity to specialize in an area where professional positions are in high demand, from the hands of outstanding professionals.

This **Postgraduate Certificate in Software Programs for Wildlife Monitoring** contains the most complete and up-to-date educational program on the market. The most important features include:

- » Case studies presented by experts in Wildlife
- » The graphic, schematic, and practical contents with which they are created, provide scientific and practical information on the disciplines that are essential for professional development
- » New developments in Wildlife Management
- » Practical exercises where the self-assessment process can be carried out to improve learning
- » Special emphasis on innovative methodologies in Wildlife Management
- » Theoretical lessons, questions to the expert, debate forums on controversial topics, and individual reflection assignments
- » Content that is accessible from any fixed or portable device with an Internet connection



Study with TECH and learn the concepts associated with wildlife populations and the processes and interactions that take place"



This Postgraduate Certificate is the best investment you can make when selecting a refresher program in Software Programs for Wildlife Monitoring"

It includes, in its Teaching staff, Professionals belonging to the veterinary field, who pour into this training the experience of their work, in addition to recognized Specialists from Reference Societies and Prestigious Universities.

The multimedia content, developed with the latest educational technology, will provide the professional with situated and contextual learning, i.e., a simulated environment that will provide immersive specialization programmed to learn in real situations.

This program is designed around Problem-Based Learning, whereby the specialist must try to solve the different professional practice situations that arise throughout the program. For this, the professional will have the help of an innovative, interactive video system made by recognized and experienced experts in Wildlife.

This program comes with the best educational material, providing you with a contextual approach that will facilitate your learning.

This 100% online Postgraduate Certificate will allow you to combine your studies with your professional work while increasing your knowledge in this field.

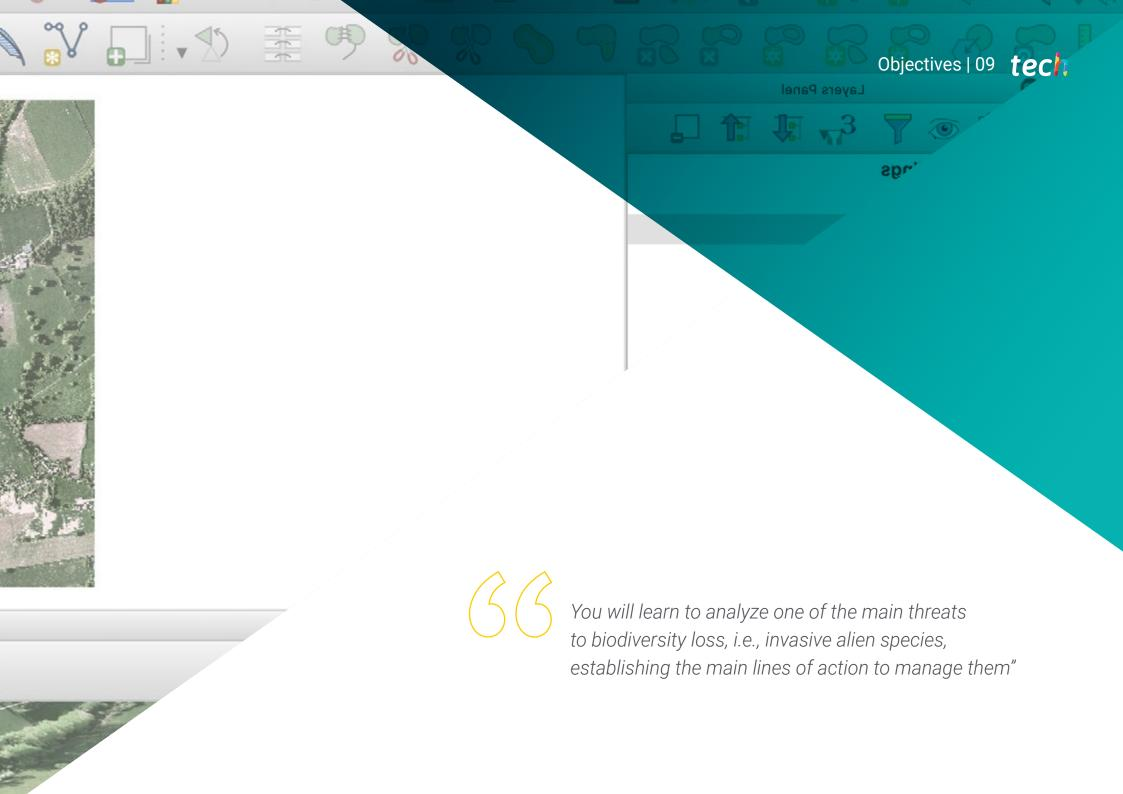


# 02 Objectives

The Postgraduate Certificate in Software Programs for Wildlife Monitoring is designed to facilitate the performance of veterinary professionals with the latest advances and most innovative strategies to in the sector.



Super 3D Map Widget




## tech 10 | Objectives



## **General Objectives**

- » Understand the potential of geographic information systems (GIS) in the management of species distribution data, their environments and monitoring strategies
- » Manage QGIS software to manage field sampling data
- » Analyze the available territorial data to obtain strategic maps that fulfill specific functions in species management
- » Represent the available information and the processed results within GIS
- » Present the main computer tools used in Wildlife Management
- » Compile the statistical bases necessary to analyze data related to Wildlife Management
- » Evaluate Statistica software for statistical data analysis
- » Thoroughly examine distance sampling and its variants using Distance software





## **Specific Objectives**

- » Understand the key functionalities offered by geographic information systems
- » Manage basic symbology and geoprocessing analysis tools in QGIS
- » Establish cartographic methodologies to manage territorial plots for species monitoring and analysis
- » Dump and represent field data linked to species using GIS
- » Manage QGIS plugins to virtually collect species distribution data
- » Create thematic maps to represent particular aspects of censuses or inventories, such as richness maps or effort maps
- » Analyze territorial variables in order to obtain species suitability maps that can be used for conservation purposes
- » Develop ecological corridors between natural areas in order to plan conservation routes for species migration
- » Understand the key concepts linked to field data collection in order to obtain correctly documented and technically feasible cartography

- » Develop the basic concepts necessary to carry out a correct statistical analysis from the data identification stage
- » Provide the fundamental skills to use statistical models in response to problems encountered
- » Assess the influence of covariates in establishing relationships of interest
- » Obtain reliable information on the conservation status of the populations under study
- » Assess population trends based on the statistical analyses carried out to make adequate decisions
- » Introduce the use of Distance software to properly import data obtained in the field
- Establish the necessary parameters in the design and configuration of data analysis using Distance



Seize the opportunity and take the step to get up to speed with the latest developments in Software Programs for Wildlife Monitoring"






#### **International Guest Director**

With a focus on Conservation and Wildlife Ecology, Allard Blom has become a prestigious Environmental Consultant. He has spent most of his professional career in non-profit organizations, including the World Wildlife Fund (WWF), where he has led numerous initiatives in collaboration with local communities in the Democratic Republic of Congo.

He has also overseen projects to counter corruption in natural resource management in Madagascar. In line with this, he has provided technical advice related to both landscape and wildlife preservation in general terms. In addition, he has played an active role in fundraising and collaborating with partners or stakeholders to manage natural protected areas.

Among his main achievements was his work in the development of the Dzanga-Sangha Special Reserve. There, he promoted a long-term sustainable financing strategy, consisting of a tri-national Conservation Trust Fund. He also designed a successful gorilla habituation scheme, which provided tourists with the opportunity to visit gorillas in their natural habitat under the supervision of the Bayaka people. In addition, he contributed significantly to the establishment of the Okapis Wildlife Reserve, which was designated a UNESCO World Heritage Site.

It is worth mentioning that he combines this work with his facet as a Scientific Researcher. In this sense, he has published multiple articles in the media specialized in Nature and Fauna. His main lines of research focus on biodiversity in protected areas of tropical forests and endangered animals such as elephants in Zaire. Thanks to this, he has been able to raise public awareness of these realities and has encouraged various organizations to intervene in favor of these causes.



## Dr. Blom, Allard

- Vice President of WWF's Integrated Global Programs in the Democratic Republic of Congo
- Collaborator in European Union Conservation Initiative to help establish Lopé National Park in Gabon, Central Africa
- Ph.D. in Production Ecology and Resource Conservation from Wageningen University
- Degree in Biology and Ecology from Wageningen University Member of: Zoological Society of New York, Conservation Society International in Virginia, United States



## tech 16 | Course Management

### Management



#### Mr. Matellanes Ferreras, Roberto

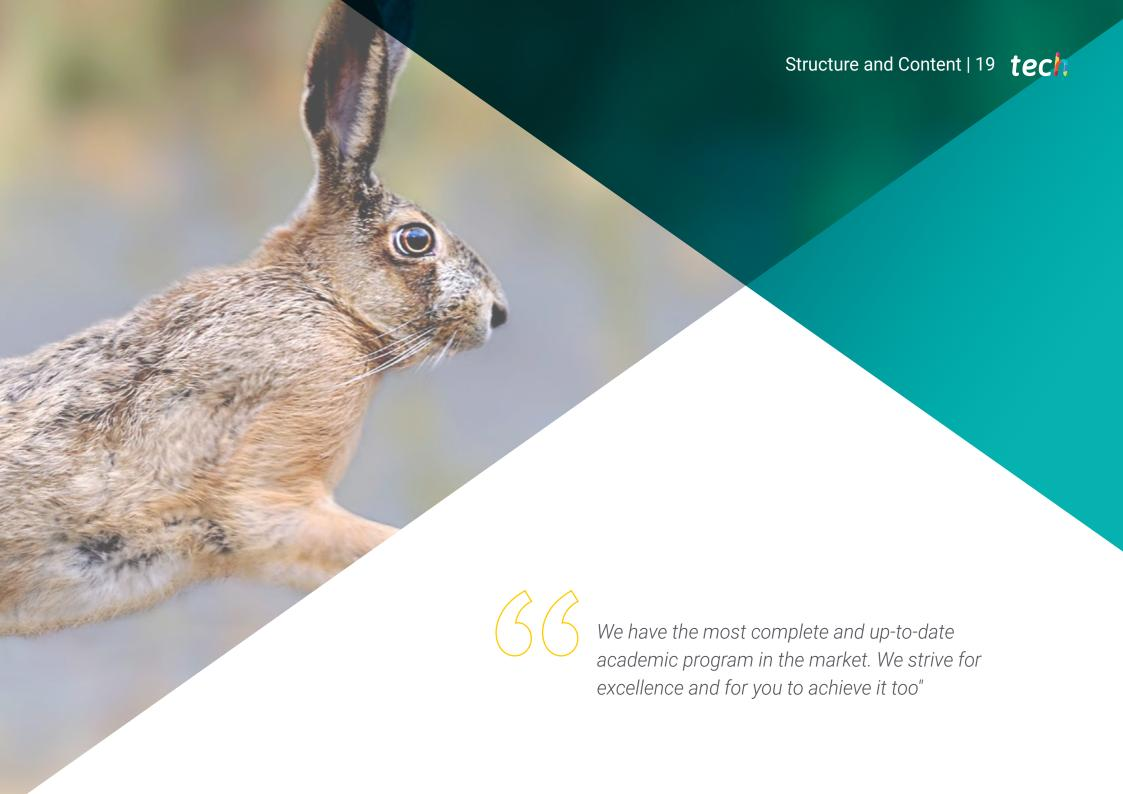
- Degree in Environmental Sciences, Rey Juan Carlos University
- Master's Degree in Training Management Management and development of training plans, European University, Madrid
- Master's Degree in Big Data and Business Intelligence, Rey Juan Carlos University
- Course on Pedagogical Aptitude in Natural Sciences, Complutense University, Madric
- Unmanned Aerial Vehicle Pilot, State Agency of Aviation Safety (AESA)
- Technician in Management of Protected Natural Spaces, Official College of Forestry Technical Engineers
- Technician in Environmental Impact Assessment, Polytechnic University, Madrid
- Professor of Geographic Information Systems applied to the conservation of species and protected natural areas
- Conservation and national biodiversity management projects linked to species and protected natural areas
- Management, documentation and monitoring of species distribution inventories
- Territorial analyses for the reintroduction of protected species
- Analysis of the conservation status of species linked to the Natura 2000 Network for European sexennial reports (Directive 92/43/ EEC and Directive 79/409/EEC)
- Inventory management of national and international wetland natural areas



#### Ms. Pérez Fernández, Marisa

- Forestry Polytechnic University of Madrid
- Master's Degree in Integrated Quality, Environmental and Occupational Health and Safety Management Systems, OHSAS
- San Pablo CEU University
- 3rd Year, Degree in Mechanical Industrial Engineering UNED
- Teaching Experience: Forest management for biodiversity conservation, natural inventories, integrated management of the natural environment, sustainable game management Technical bases and Technical Hunting Plans
- Senior Technician in Environmental Assessment, Engineering and Environmental Quality Management TRAGSATEC
- Technical Assistant TECUM Project (Tackling Environmental Crimes through standardized Methodologies) B&S Europe
- Field instructor on the Forest Arsonist Profiling project Environmental and Urban Planning Prosecutor's Office General Prosecutor's Office of the State
- Environmental Technician SEPRONA Spanish Civil Guard Headquarter
- Environmental Work Management of the Fraga-Mequinenza Gas Pipeline ENDESA Gas Transporter IIMA CONSULTING FIRM





## tech 20 | Structure and Content


## **Module 1.** Spatial Management of Species using Geographic Information Systems in QGIS

- 1.1. Introduction to Geographic Information Systems (GIS)
  - 1.1.1. Introduction to Geographic Information Systems
  - 1.1.2. Mapping File Formats for Species Analysis
  - 1.1.3. Main Geoprocessing Analyses for Species Management
- 1.2. Reference Systems in Map Files
  - 1.2.1. The Importance of Reference Systems in the Visualization and Accuracy of Field Data Linked to Species Distribution
  - 1.2.2. Examples of Correct and Incorrect Data Management in Species Domains
- 1.3. OGIS Interface
  - 1.3.1. Introduction to OGIS
  - 1.3.2. Interface and Sections to be Analyzed and Data Display
- 1.4. Data Visualization and Display on QGIS
  - 1.4.1. Visualizing Mapping Data on QGIS
  - 1.4.2. Attribute Tables for Querying and Documenting Information
  - 1.4.3. Symbolism for Sample Representation
- 1.5. QGIS Plug-ins for Species Mapping and Analysis
  - 1.5.1. QGIS Plug-ins
  - 1.5.2. GBIF Plug-in
  - 1.5.3. Natusfera Plug-in
  - 1.5.4. Species Explorer Plug-in
  - 1.5.5. Citizen Science Platforms and Other Analysis Plug-ins
- 1.6. Cartographic Management of Sample Plots and Field Monitoring
  - 1.6.1. Geometric Planning of Sampling Plots and Grids
  - 1.6.2. Representation of Distribution Data, Sampling Data and Transects in the Field
- 1.7. Species Richness and Effort Maps
  - 1.7.1. Analysis of Species Richness Data
  - 1.7.2. Representation of Richness Maps
  - 1.7.3. Analysis of Effort Data
  - 1.7.4. Representation of Effort Maps

- 1.8. Practical Example: Multi-Criteria Analysis for Species Suitability Maps
  - 1.8.1. Introduction to the Use of Land Suitability Maps
  - 1.8.2. Analysis of Environmental Variables Linked to the Species
  - 1.8.3. Analysis of Suitability Values for the Variables
  - 1.8.4. Elaboration of Land Suitability Maps for Species
- 1.9. Creation of Ecological Corridors for Species Distribution
  - 1.9.1. Introduction to Spatial Connectivity Strategies to Create Ecological Corridors
  - 1.9.2. Resistance and Friction Maps vs. Suitability Maps
  - 1.9.3. Identification of Connectivity Points
  - 1.9.4. Development of Ecological Corridors for Species Distribution
- 1.10. Considerations for Field Data Collection
  - 1.10.1. Available Technologies
  - 1.10.2. Device Configuration prior to Data Collection
  - 1.10.3. Technical Considerations in Data Documentation
  - 1.10.4. Considerations according to the Scale of Work

#### Module 2. Wildlife Management Software: Statistica and Distance

- 2.1. Statistica: Descriptive Statistics
  - 2.1.1. Introduction
  - 2.1.2. Statisticians
    - 2.1.2.1. Sample Size
    - 2.1.2.2. Media
    - 2.1.2.3. Fashion
    - 2.1.2.4. Standard Deviation
    - 2.1.2.5. Coefficient of Variation
    - 2.1.2.6. Variance
  - 2.1.3. Use in Statistica
- 2.2. Statistica: Probability and Statistical Significance
  - 2.2.1. Probability
  - 2.2.2. Statistical Significance
  - 2.2.3. Distributions
    - 2.2.3.1. Transformations



## Structure and Content | 21 tech

2.3.	Statistica:	Statistical	Tests

2.3.1. A Sample

2.3.1.1. Chi-Squared

2.3.1.2. Binomial

2.3.1.3. Runs

2.3.2. Two Related Samples

2.3.2.1. Test

2.3.2.2. Signs

2.3.2.3. McNemar

2.3.3. Two Independent Samples

2.3.3.1. Mann-Whitney U Test

2.3.3.2. Kolmoronov-Smirnov Test

2.3.3.3. Moses Extreme Reactions Test

2.3.3.4. Wald-Wolfowitz Runs Test

2.3.4. Various Independent Samples

2.3.4.1. Kruskal-Wallis H Test

2.3.4.2. Median

2.3.5. Various Related Samples

2.3.5.1. Friedman

2.3.5.2. Kendall W Test

2.3.5.3. Cochran Q Test

#### 2.4. Statistics: Regressions

2.4.1. Linear Regression

2.4.2. Assumptions

2.4.2.1. Waste Analysis

2.4.2.2. Absence of Collinearity

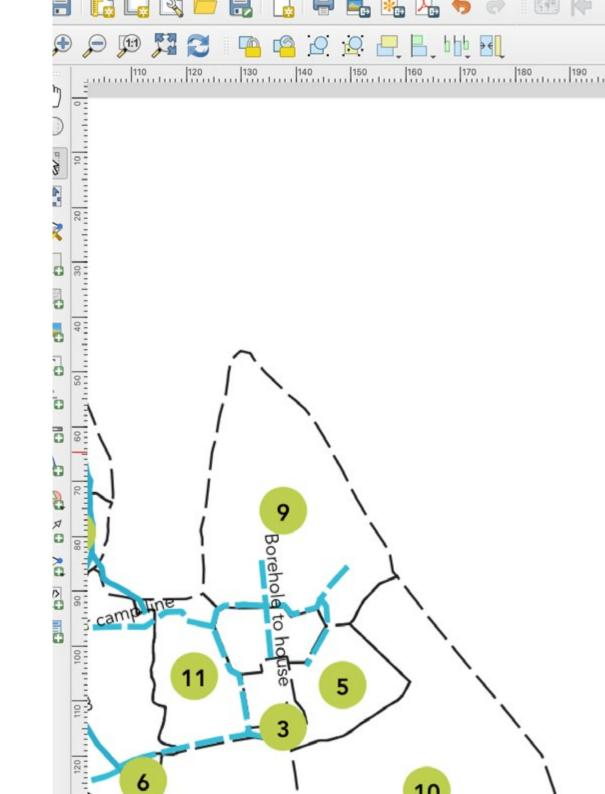
2.4.2.3. Choosing the Number of Variables

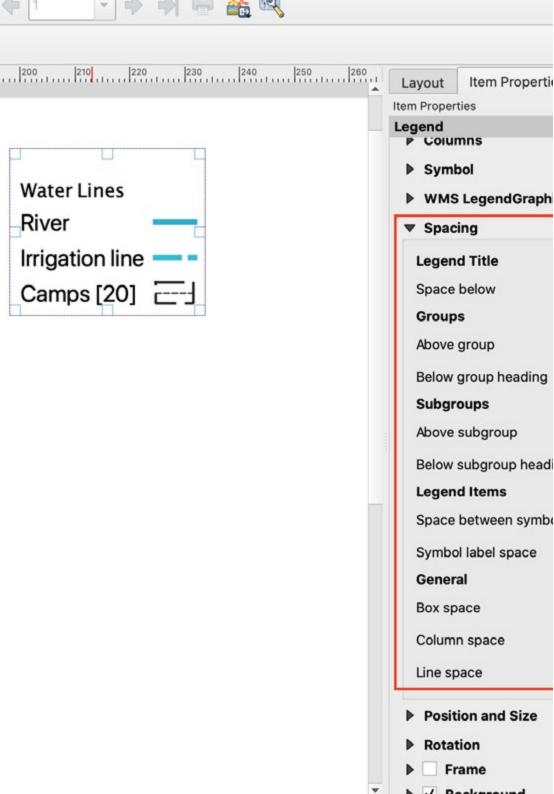
## tech 22 | Structure and Content

- 2.5. Statistics: Analysis of Variance (ANOVA)
  - 2.5.1. Requirements
  - 2.5.2. Post-Hoc Test
  - 2.5.3. Models
    - 2.5.3.1. Fixed Effects
    - 2.5.3.2. Random Effects
    - 2.5.3.3. Mixed
  - 2.5.4. Fitted ANOVA
  - 2.5.5. Covariance Analysis
  - 2.5.6. ANOVA from Repeated Measures
- 2.6. Statistica: Data Import
  - 2.6.1. Data Import
  - 2.6.2. Data Entry
- 2.7. Statistics: Definition of Variables
  - 2.7.1. Qualitative
    - 2.7.1.1. Attributes
    - 2.7.1.2. Ordinal
  - 2.7.2. Quantitative
    - 2.7.2.1. Discrete
    - 2.7.2.2. Continuous
  - 2.7.3. Use in Statistica



This training will allow you to advance in your career in a comfortable way"





## Structure and Content | 23 tech

- Distance: Introduction
  - 2.8.1. Types of Transects
    - 2.8.1.1. Line Transect
    - 2.8.1.2. Point Transect
  - 2.8.2. Calculating Distances
    - 2.8.2.1. Radially
    - 2.8.2.2. Perpendicularly
  - Objects 2.8.3.
    - 2.8.3.1. Individual
    - 2.8.3.2. Clusters
  - 2.8.4. **Detection Function** 
    - 2.8.4.1. Selection Criteria
    - 2.8.4.2. Key Functions
      - 2.8.4.2.1. Uniform
      - 2.8.4.2.2. Seminormal
      - 2.8.4.2.3. Negative Exponential

      - 2.8.4.2.4. Risk Rate
- Distance: Approximation
  - 2.9.1. AIC
    - 2.9.1.1. Limitations
  - 2.9.2. Data Analysis
  - 2.9.3. Stratification
- 2.10. Distance: Example

  - 2.10.1. Data Entry
  - 2.10.2. Analysis Settings
  - 2.10.3. Truncation
  - 2.10.4. Data Grouping
  - 2.10.5. Stratification
  - 2.10.6. Validating Results



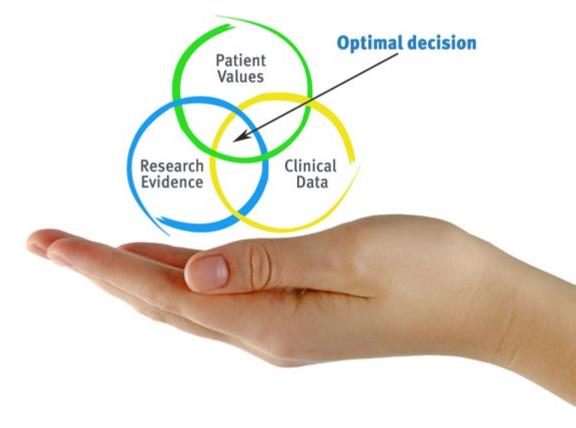


## tech 26 | Methodology

#### At TECH we use the Case Method

What should a professional do in a given situation? Throughout the program you will be presented with multiple simulated clinical cases based on real patients, where you will have to investigate, establish hypotheses and, finally, resolve the situation. There is an abundance of scientific evidence on the effectiveness of the method. Specialists learn better, faster, and more sustainably over time.

With TECH you will experience a way of learning that is shaking the foundations of traditional universities around the world.



According to Dr. Gérvas, the clinical case is the annotated presentation of a patient, or group of patients, which becomes a "case", an example or model that illustrates some peculiar clinical component, either because of its teaching power or because of its uniqueness or rarity. It is essential that the case is based on current professional life, in an attempt to recreate the actual conditions in a veterinarian's professional practice.



Did you know that this method was developed in 1912, at Harvard, for law students? The case method consisted of presenting students with real-life, complex situations for them to make decisions and justify their decisions on how to solve them. In 1924, Harvard adopted it as a standard teaching method"

#### The effectiveness of the method is justified by four fundamental achievements:

- 1. Veterinarians who follow this method not only manage to assimilate concepts, but also develop their mental capacity through exercises to evaluate real situations and knowledge application
- 2. Learning is solidly translated into practical skills that allow the student to better integrate into the real world.
- 3. Ideas and concepts are understood more efficiently, given that the example situations are based on real-life.
- **4.** The feeling that the effort invested is effective becomes a very important motivation for veterinarians, which translates into a greater interest in learning and an increase in the time dedicated to working on the course.





## **Relearning Methodology**

At TECH we enhance the case method with the best 100% online teaching methodology available: Relearning.

This university is the first in the world to combine the study of clinical cases with a 100% online learning system based on repetition, combining a minimum of 8 different elements in each lesson, a real revolution with respect to the mere study and analysis of cases.

Veterinarians will learn through real cases and by resolving complex situations in simulated learning environments. These simulations are developed using state-of-the-art software to facilitate immersive learning.





## Methodology | 29 tech

At the forefront of world teaching, the Relearning method has managed to improve the overall satisfaction levels of professionals who complete their studies, with respect to the quality indicators of the best online university (Columbia University).

With this methodology more than 65,000 veterinarians have been trained with unprecedented success in all clinical specialties, regardless of the surgical load. Our teaching method is developed in a highly demanding environment, where the students have a high socio-economic profile and an average age of 43.5 years.

Relearning will allow you to learn with less effort and better performance, involving you more in your training, developing a critical mindset, defending arguments, and contrasting opinions: a direct equation for success.

In our program, learning is not a linear process, but rather a spiral (learn, unlearn, forget, and re-learn). Therefore, we combine each of these elements concentrically.

The overall score obtained by TECH's learning system is 8.01, according to the highest international standards.

This program offers the best educational material, prepared with professionals in mind:



#### **Study Material**

All teaching material is produced by the specialists who teach the course, specifically for the course, so that the teaching content is highly specific and precise.

These contents are then applied to the audiovisual format, to create the TECH online working method. All this, with the latest techniques that offer high quality pieces in each and every one of the materials that are made available to the student.



#### **Latest Techniques and Procedures on Video**

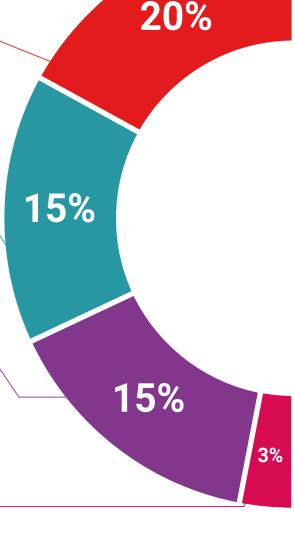
TECH introduces students to the latest techniques, the latest educational advances and to the forefront of current and procedures of veterinary techniques. All of this in direct contact with students and explained in detail so as to aid their assimilation and understanding. And best of all, you can watch the videos as many times as you like.



#### **Interactive Summaries**

The TECH team presents the contents attractively and dynamically in multimedia lessons that include audio, videos, images, diagrams, and concept maps in order to reinforce knowledge.

This exclusive educational system for presenting multimedia content was awarded by Microsoft as a "European Success Story".





#### **Additional Reading**

Recent articles, consensus documents and international guidelines, among others. In TECH's virtual library, students will have access to everything they need to complete their course.

## Expert-Led Case Studies and Case Analysis Therefore, TECH presents real cases in which

Effective learning ought to be contextual. Therefore, TECH presents real cases in which the expert will guide students, focusing on and solving the different situations: a clear and direct way to achieve the highest degree of understanding.

### **Testing & Retesting**



We periodically evaluate and re-evaluate students' knowledge throughout the program, through assessment and self-assessment activities and exercises, so that they can see how they are achieving their goals.

#### Classes



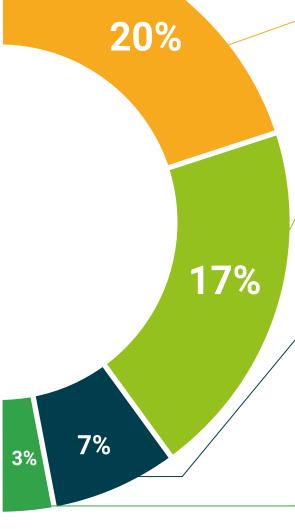
There is scientific evidence suggesting that observing third-party experts can be useful.

Learning from an Expert strengthens knowledge and memory, and generates confidence in future difficult decisions.

#### **Quick Action Guides**



TECH offers the most relevant contents of the course in the form of worksheets or quick action guides. A synthetic, practical, and effective way to help students progress in their learning.







## tech 34 | Certificate

This program will allow you to obtain your **Postgraduate Certificate in Software Programs for Wildlife Monitoring** endorsed by **TECH Global University**, the world's largest online university.

**TECH Global University** is an official European University publicly recognized by the Government of Andorra (*official bulletin*). Andorra is part of the European Higher Education Area (EHEA) since 2003. The EHEA is an initiative promoted by the European Union that aims to organize the international training framework and harmonize the higher education systems of the member countries of this space. The project promotes common values, the implementation of collaborative tools and strengthening its quality assurance mechanisms to enhance collaboration and mobility among students, researchers and academics.

This **TECH Global University** title is a European program of continuing education and professional updating that guarantees the acquisition of competencies in its area of knowledge, providing a high curricular value to the student who completes the program.

Title: Postgraduate Certificate in Software Programs for Wildlife Monitoring

Modality: **online** 

Duration: 8 weeks

Accreditation: 12 ECTS



Mr./Ms. \_\_\_\_\_, with identification document \_\_\_\_\_ has successfully passed and obtained the title of:

#### Postgraduate Certificate in Software Programs for Wildlife Monitoring

This is a program of 360 hours of duration equivalent to 12 ECTS, with a start date of dd/mm/yyyy and an end date of dd/mm/yyyy.

TECH Global University is a university officially recognized by the Government of Andorra on the 31st of January of 2024, which belongs to the European Higher Education Area (EHEA).

In Andorra la Vella, on the 28th of February of 2024



<sup>\*</sup>Apostille Convention. In the event that the student wishes to have their paper diploma issued with an apostille, TECH Global University will make the necessary arrangements to obtain it, at an additional cost.

health confidence people
education information tutors
guarantee accreditation teaching
institutions technology learning



# Postgraduate Certificate Software Programs for Wildlife Monitoring

- » Modality: online
- » Duration: 12 weeks
- » Certificate: TECH Global University
- » Credits: 12 ECTS
- » Schedule: at your own pace
- » Exams: online

