



Postgraduate Diploma

Port Layout

» Modality: online

» Duration: 6 months

» Certificate: TECH Global University

» Credits: 6 ECTS

» Schedule: at your own pace

» Exams: online

 $We b site: {\color{blue}www.techtitute.com/us/engineering/postgraduate-diploma/postgraduate-diploma-port-layout}\\$

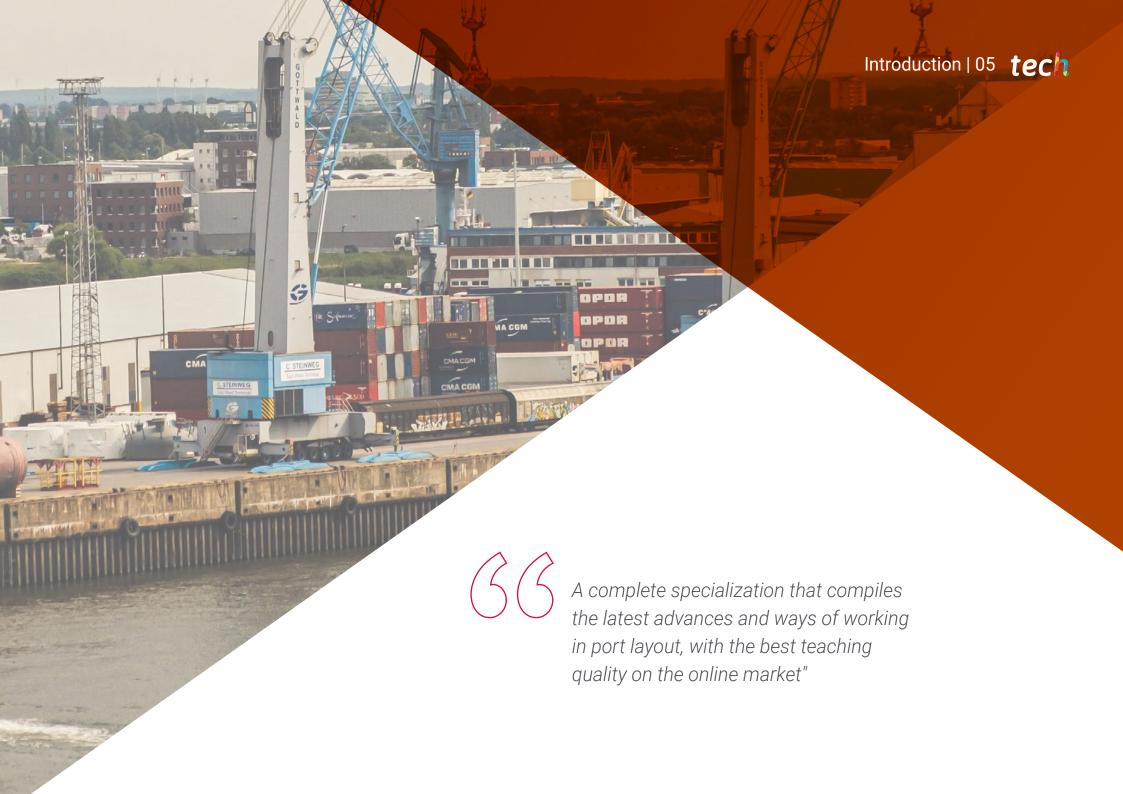
Index

 $\begin{array}{c|c} \hline 01 & 02 \\ \hline & Dijectives \\ \hline & p.4 \\ \hline \\ \hline 03 & 04 \\ \hline & Course Management \\ \hline & p.12 \\ \hline \end{array} \begin{array}{c} Objectives \\ \hline & 05 \\ \hline \\ Structure and Content \\ \hline & p.16 \\ \hline \end{array} \begin{array}{c} Methodology \\ \hline \\ & p.20 \\ \hline \end{array}$

06

Certificate





tech 06 | Introduction

This Postgraduate Diploma is configured on the basis of modules of high educational impact that will take you through the most advanced knowledge in port layout.

The Maritime Climate and Wave Study module begins with the study of wave and swell theory, including the characterization of waves and their breaking forms. It also includes the determination of the rest of the maritime climate parameters, the methodology for data collection, the maritime climate ROM program and, finally, the study of the physical wave models and the compilation of the most important software available in maritime engineering.

The Maritime Port Layout and Berthing Works module is the first port infrastructure design module of the Postgraduate Diploma. Firstly, it focuses on the maritime layout of the Port including both plan and elevation dimensioning. Sizing is based on the ROM Maritime Works Recommendations.

Due to the globalization of the economy, logistics, which has become the competitive engine for trade and industry, is reducing the time and cost of transportation and evolving in ways that increasingly reduce negative environmental and social impacts.

During the execution of port infrastructure works, knowledge of the different specific work units, construction materials and the appropriate choice of machinery plays a fundamental role.

This is why it is essential to plan the construction properly and always taking into account the different recommendations issued by official bodies such as State Ports and the experience of experts in the field, the module also develops the content of the Guide of Good Practices in the Execution of Maritime Works issued by that institution.

This **Postgraduate Diploma in Port Layout** contains the most complete and up-todate educational program on the market. Its most notable features are:

- The development of practical cases presented by experts in Port Layout
- The graphic, schematic, and practical contents with which they are created provide scientific and practical information on the disciplines that are essential for professional development
- Practical exercises where self-assessment can be used to improve learning
- Its special emphasis on innovative methodologies in Port Layout
- Theoretical lessons, questions to the expert, debate forums on controversial topics, and individual reflection assignments
- Content that is accessible from any fixed or portable device with an Internet connection



A complete in-depth study of the most current criteria in the different aspects of port layout"



A quality program that will allow you not only to follow the specialization, but also to have complementary support and information banks available"

Its teaching staff includes professionals from the field of civil engineering, who bring to this specialization the experience of their work, as well as recognized specialists from leading companies and prestigious universities.

The multimedia content, developed with the latest educational technology, will provide the professional with situated and contextual learning, i.e., a simulated environment that will provide immersive learning programmed to learn in real situations.

This program is designed around Problem-Based Learning, whereby the professional must try to solve the different professional practice situations that arise throughout the Postgraduate Diploma. For this purpose, the professional will be assisted by an innovative interactive video system developed by renowned and experienced experts in Port Layout.

This program has the best teaching material available online or downloadable, to make it easier for you to manage your study and effort.

A very complete specialization, created with the objective focused on bringing our students to the highest level of competence.







tech 10 | Objectives




General Objective

• Create future professionals capable of addressing actions and solutions in the field of port infrastructures, from a multidisciplinary perspective and based on the investigation of the design of maritime works and the elements that influence it



A stimulating professional growth journey designed to keep you interested and motivated throughout the program"





Specific Objectives

Module 1. Maritime Climate and Wave Study

- Delve into the theory of waves, and the characterization of them and their breakage forms
- Delve into the determination of maritime climate parameters that influence the design of port infrastructures
- Be familiar with the recommendations of maritime works of maritime climate and with the physical wave models
- Delve into the compilation of the most widely used software available in the maritime engineering profession

Module 2. Maritime Port Layout and Berthing Works

- Delve into the maritime layout of a port based on ROM maritime works recommendations
- Analyze the most convenient structural typology of the dock
- Delve into the design of docks
- Delve into the typologies of berthing works, the advantages and disadvantages of each type and the construction procedures of such works
- Delve into the structural design of berthing works

Module 3. Port Management, Operation and Maintenance

- Understand the role of logistics and the importance of the ports
- Delve into the different agents comprising the port community
- Delve into the role of port authorities and become familiar with their functions and classifications
- Have a global vision of port management, operation and maintenance of port infrastructures
- Delve into the different elements for the instrumentation and monitoring of maritime works

- Analyze the required inspections in time and form of the different elements of the port works
- Gain an in-depth knowledge of the ability to undertake a conservation or repair project for any port infrastructure

Module 4. BIM Applied to Maritime Works

- Expand general concepts frequently used in BIM environments
 Delve into the global strategy for the implementation of the BIM methodology in the realization of a construction project
- Gain in-depth study of the application of BIM Methodology in the construction and maintenance processes of port infrastructure
- Delve into the design of a maritime project using the BIM Methodology
- Use the appropriate tools to carry out BIM measurement and management of marine works projects
- Handle the BIM Guide of the State-owned Port System of July 2019





tech 14 | Course Management

Management



Mr. Angulo Vedriel, Rafael

- Positions: Civil Engineer
- Master's Degree studies in Civil Engineering
- Ph.D. in Civil Engineering
- Project manager and Design Manager both in Spain and on secondment in Latam, Middle East and Southeast Asia
- PMP © certification for project management


Professors

Mr. Tordesillas García, Víctor Manuel

- Positions: Civil Engineer, Polytechnical University of Madrid
- Mentions in Civil Construction and Hydrology
- Experience has focused on project management and infrastructure design in maritime engineering

Mr. Cortés Millares, Javier

- Positions: Engineer in Theory and Practical Application of the Finite Element Method and Simulation
- University Expert in Design and Management of Water Supply, Urban Drainage and Wastewater Treatment Systems by the University of Zaragoza
- University Professor at the Faculty of Civil Engineering
- Degree in Civil Engineering from the Polytechnic University of Valencia
- BASF Award: "Expansion Works Line 5 VLC subway" ETSICCP (UPV)







tech 18 | Structure and Content

Module 1. Maritime Climate and Wave Study

- 1.1. Wave Theory
 - 1.1.1. Wave Mechanics
 - 1.1.2. Classification of Waves in the Sea
 - 1.1.3. General Characteristics of a Wave
- 1.2. Waves
 - 1.2.1. Characterization of Waves
 - 1.2.2. Forms of Wave Breaking
- 1.3. Effects Produced by Waves
 - 1.3.1. Diffraction
 - 1.3.2. Refraction
 - 1.3.3. Breakage
 - 1.3.4. Shoaling
 - 1.3.5. Other
- 1.4. Sea Level and Tides
- 1.5. Characterization of the Marine Environment
- 1.6. Data Collection Methodologies
- 1.7. Measurement Network in Spain
- 1.8. Rom Maritime Climate Program
- 1.9. Physical Wave Models
- 1.10. Marine Engineering Software

Module 2. Maritime Port Layout and Berthing Works

- 2.1. Maritime Port Layout: Elevation Requirements
 - 2.1.1. Project Criteria
 - 2.1.2. Ship
 - 2.1.3. Water Level
 - 2.1.4. Bottom
- 2.2. Maritime Port Layout: Plan Requirements
 - 2.2.1. Navigation Areas
 - 2.2.2. Harbour Mouth
 - 2.2.3. Maneuver
 - 2.2.4. Docks and Maneuvers
 - 2.2.5. Operation

- 2.3. Port Plan Dimensioning
- 2.4. General Considerations for Location, Orientation and Alignments
- 2.5. Determination of the Number of Berths
- 2.6. Length of Berthing Line
- 2.7. Dimensioning of Heels and Ramps
- 2.8. Determination of Width
- 2.9. Port Elevation Dimensioning
 - 2.9.1. Dock Superstructure Crest Elevation
 - 2.9.2. Mooring Berthing Ditch
 - 2.9.3. Longitudinal Profile of Heels and Ramps
 - 2.9.4. Operating Area Slopes
- 2.10. General and Classification of Berthing Works
 - 2.10.1. General Aspects on Berthing Works
 - 2.10.2. General and Functional Classification
- 2.11. Mooring and Berthing Works: Structural Typology
 - 2.11.1. Classification According to Structural Typology
- 2.12. Main Elements of the Berthing Work
 - 2.12.1. Berthing Works: Geotechnical and Seismic Parameters
 - 2.12.2. Berthing Works: Morphological, Climatic and Environmental Parameters
 - 2.12.3. Berthing Works: Construction and Material Parameters, Use and Operation, and Maintenance and Conservation
- 2.13. Examples of Berthing Works and Characteristics

Module 3. Port Management, Operation and Maintenance

- 3.1. General Aspects and Organization of the Ports
 - 3.1.1. Logistics
 - 3.1.2. Sea Port
 - 3.1.3. Unctad Classification
 - 3.1.4. Functions
 - 3.1.5. Port Community
- 3.2. Port Authority
- 3.3. Port Terminals

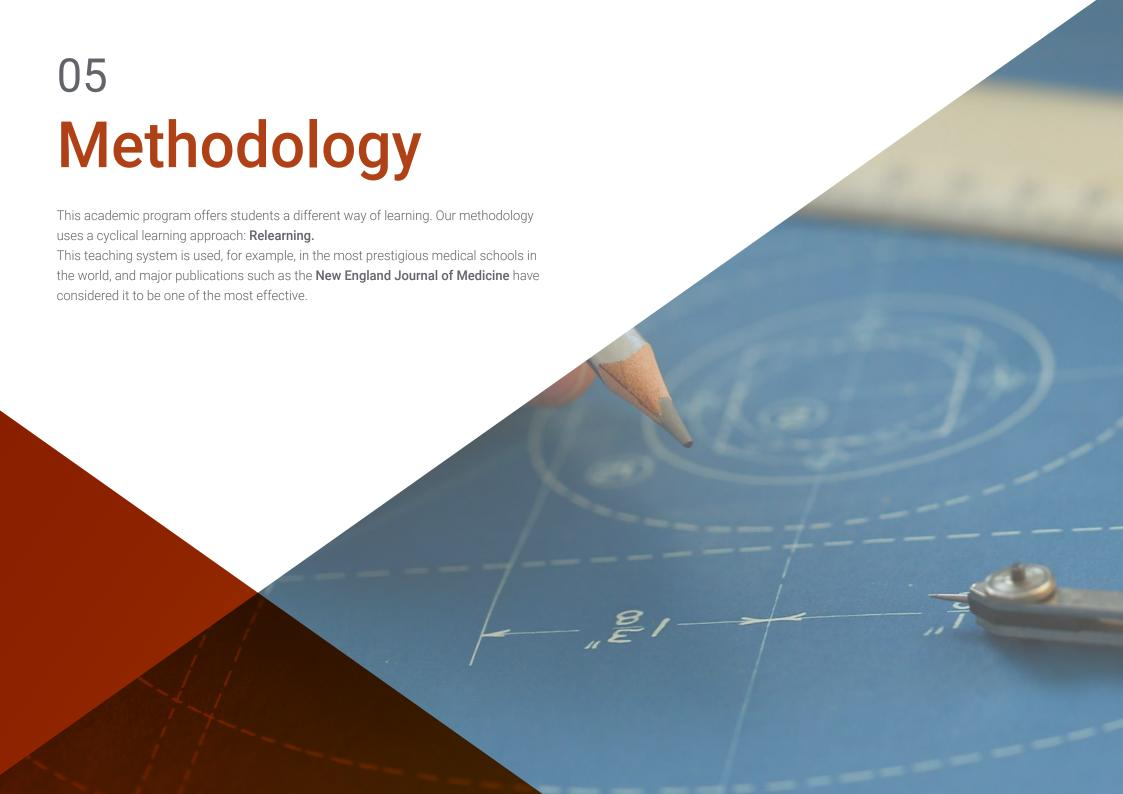
Structure and Content | 19 tech

- 3.4. Spanish Port System
 - 3.4.1. Regulation
 - 3.4.2. Model
- 3.5. Port Services
- 3.6. Commercial Port Customers
- 3.7. Agents Providing Services
- 3.8. Port Services
- 3.9. Port Services Classification
- 3.10. Port Services Management
- 3.11. Port Fees
 - 3.11.1. Port Operation: General Aspects
 - 3.11.2. Port Operation: Types
- 3.12. Instrumentation, Monitoring and Inspection for Port Infrastructure Maintenance
 - 3.12.1. Instruments
 - 3.12.2. Monitoring
 - 3.12.3. Inspection
- 3.13. Breakdowns and Auscultation of Port Infrastructure
- 3.14. Reparation and Conservation of Port Infrastructure

Module 4. BIM Applied to Maritime Works

- 4.1. BIM Methodology
 - 4.1.1. BIM Introduction
 - 4.1.2. BIM General Aspects
 - 4.1.3. BIM: Current Status
 - 4.1.4. BIM: Key Factors
- 4.2. Application of BIM Methodology
- 4.3. BIM: Software
- 4.4. File Exchange
- 4.5. Collaborative Systems
- 4.6. BIM: Pillars

- 4.7. Implementation and BIM Lifecycle
 - 4.4.1. Life Cycle and BIM Implementation
 - 4.4.2. BIM Maturity Levels
 - 4.4.3. BIM Document Management
 - 4.4.4. BIM Team and Roles
 - 4.4.5. Port Services Management
- 4.8. BIM Implementation Phases and Examples
 - 4.8.1. BIM Implementation Phases
 - 4.8.2. Examples
- 4.9. Design and BIM Modeling, Sheltering Works and Ramparts
 - 4.9.1. BIM: Previous Information
 - 4.9.2. BIM: Design and Modeling of Sheltering Works and Ramparts
- 4.10. Design and BIM Modeling of Berthing and Equipment Works
 - 4.10.1. BIM: Design and Modeling of Berthing Works
 - 4.10.2. BIM: Design and Modeling of Nautical Equipment
- 4.11. Construction Planning with BIM
 - 4.11.1. Introduction to BIM Planning
 - 4.11.2. Planning with Navisworks
 - 4.11.3. Planning with Timeliner
 - 4.11.4. 4D Simulation and Virtual Flight
- 4.12. BIM Measurements
 - 4.12.1. General Aspects for BIM Measurements
 - 4.12.2. Creation of Planning Tables for Measurements in Revit
 - 4.12.3. Export to Excel of BIM Measurements from Revit
- 4.13. BIM Guide to the State-Owned Port System: General Aspects
- 4.14. BIM Guide to the State-Owned Port System: Application to Port Infrastructure
- 4.15. Port Operations
- 4.16. Berthing Works: Parameters for the Choice of Structural Typology
- 4.17. Classification of Berthing and Mooring Works according to the Structural Typology of their Parts





tech 22 | Methodology

Case Study to contextualize all content

Our program offers a revolutionary approach to developing skills and knowledge. Our goal is to strengthen skills in a changing, competitive, and highly demanding environment.



At TECH, you will experience a learning methodology that is shaking the foundations of traditional universities around the world"



You will have access to a learning system based on repetition, with natural and progressive teaching throughout the entire syllabus.



The student will learn to solve complex situations in real business environments through collaborative activities and real cases.

A learning method that is different and innovative

This TECH program is an intensive educational program, created from scratch, which presents the most demanding challenges and decisions in this field, both nationally and internationally. This methodology promotes personal and professional growth, representing a significant step towards success. The case method, a technique that lays the foundation for this content, ensures that the most current economic, social and professional reality is taken into account.



Our program prepares you to face new challenges in uncertain environments and achieve success in your career"

The case method is the most widely used learning system in the best faculties in the world. The case method was developed in 1912 so that law students would not only learn the law based on theoretical content. It consisted of presenting students with real-life, complex situations for them to make informed decisions and value judgments on how to resolve them. In 1924, Harvard adopted it as a standard teaching method.

What should a professional do in a given situation? This is the question that you are presented with in the case method, an action-oriented learning method. Throughout the program, the studies will be presented with multiple real cases. They will have to combine all their knowledge and research, and argue and defend their ideas and decisions.

tech 24 | Methodology

Relearning Methodology

TECH effectively combines the Case Study methodology with a 100% online learning system based on repetition, which combines 8 different teaching elements in each lesson.

We enhance the Case Study with the best 100% online teaching method: Relearning.

In 2019, we obtained the best learning results of all online universities in the world.

At TECH, you will learn using a cutting-edge methodology designed to train the executives of the future. This method, at the forefront of international teaching, is called Relearning.

Our university is the only one in the world authorized to employ this successful method. In 2019, we managed to improve our students' overall satisfaction levels (teaching quality, quality of materials, course structure, objectives...) based on the best online university indicators.



Methodology | 25 tech

In our program, learning is not a linear process, but rather a spiral (learn, unlearn, forget, and re-learn). Therefore, we combine each of these elements concentrically.

This methodology has trained more than 650,000 university graduates with unprecedented success in fields as diverse as biochemistry, genetics, surgery, international law, management skills, sports science, philosophy, law, engineering, journalism, history, and financial markets and instruments. All this in a highly demanding environment, where the students have a strong socio-economic profile and an average age of 43.5 years.

Relearning will allow you to learn with less effort and better performance, involving you more in your training, developing a critical mindset, defending arguments, and contrasting opinions: a direct equation for success.

From the latest scientific evidence in the field of neuroscience, not only do we know how to organize information, ideas, images and memories, but we know that the place and context where we have learned something is fundamental for us to be able to remember it and store it in the hippocampus, to retain it in our long-term memory.

In this way, and in what is called neurocognitive context-dependent e-learning, the different elements in our program are connected to the context where the individual carries out their professional activity.

This program offers the best educational material, prepared with professionals in mind:



Study Material

All teaching material is produced by the specialists who teach the course, specifically for the course, so that the teaching content is highly specific and precise.

These contents are then applied to the audiovisual format, to create the TECH online working method. All this, with the latest techniques that offer high quality pieces in each and every one of the materials that are made available to the student.



Classes

There is scientific evidence suggesting that observing third-party experts can be useful.

Learning from an Expert strengthens knowledge and memory, and generates confidence in future difficult decisions.



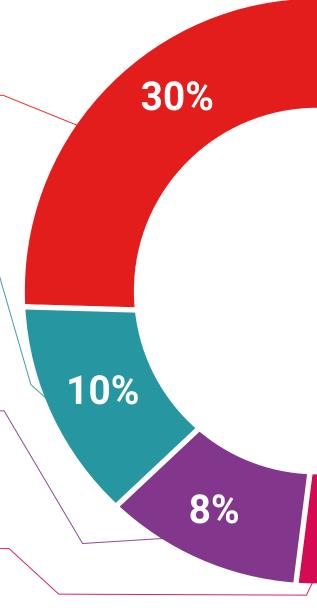
Practising Skills and Abilities

They will carry out activities to develop specific skills and abilities in each subject area. Exercises and activities to acquire and develop the skills and abilities that a specialist needs to develop in the context of the globalization that we are experiencing.



Additional Reading

Recent articles, consensus documents and international guidelines, among others. In TECH's virtual library, students will have access to everything they need to complete their course.



Methodology | 27 tech



Students will complete a selection of the best case studies chosen specifically for this program. Cases that are presented, analyzed, and supervised by the best specialists in the world.



Interactive Summaries

The TECH team presents the contents attractively and dynamically in multimedia lessons that include audio, videos, images, diagrams, and concept maps in order to reinforce knowledge.

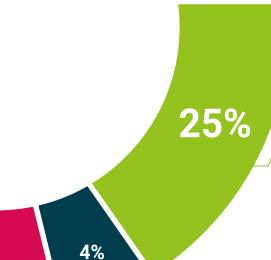


This exclusive educational system for presenting multimedia content was awarded by Microsoft as a "European Success Story".

Testing & Retesting

We periodically evaluate and re-evaluate students' knowledge throughout the program, through assessment and self-assessment activities and exercises, so that they can see how they are achieving their goals.





3%

20%





tech 32 | Certificate

This program will allow you to obtain your **Postgraduate Diploma in Port Layout** endorsed by **TECH Global University**, the world's largest online university.

TECH Global University, is an official European University publicly recognized by the Government of Andorra (official bulletin). Andorra is part of the European Higher Education Area (EHEA) since 2003. The EHEA is an initiative promoted by the European Union that aims to organize the international training framework and harmonize the higher education systems of the member countries of this space. The project promotes common values, the implementation of collaborative tools and strengthening its quality assurance mechanisms to enhance collaboration and mobility among students, researchers and academics.

This **TECH Global University** title, is a European program of continuing education and professional updating that guarantees the acquisition of competencies in its area of knowledge, providing a high curricular value to the student who completes the program.

Title: Postgraduate Diploma in Port Layout

Modality: online

Duration: 6 months

Accreditation: 24 ECTS



Mr./Ms. ______ with identification document ______ has successfully passed and obtained the title of:

Postgraduate Diploma in Port Layout

This is a program of 600 hours of duration equivalent to 24 ECTS, with a start date of dd/mm/yyyy and an end date of dd/mm/yyyy.

TECH Global University is a university officially recognized by the Government of Andorra on the 31st of January of 2024, which belongs to the European Higher Education Area (EHEA).

In Andorra la Vella, on the 28th of February of 2024



^{*}Apostille Convention. In the event that the student wishes to have their paper diploma issued with an apostille, TECH GLOBAL will make the necessary arrangements to obtain it, at an additional cost.

tech global university Postgraduate Diploma Port Layout » Modality: online

- » Duration: 6 months
- » Certificate: TECH Global University
- » Credits: 6 ECTS
- » Schedule: at your own pace
- » Exams: online

